The bright part

The path leads us from the woods across the field past the farm "pr' Zazk " along the cart track and the road up to the crossroads in the centre of the village Hudo, from there onto the local road to the village Brezje pri Tržiču (St. Neža).


The third section of the route - length 2.90 km



The sad part

At the crossroads the path turns left past the branch for Popovo, then goes through Vadiče and beyond to the village Leše.

The fourth section of the route - length 2.20 km



The glorious part

At the bottom of the village Leše the path turns left and follows the road through to the local road Peračica, which then connects at the crossing to the already walked part of the path.

The fifth section of the route - length 2.75 km.

The path then leads us back to the Basilica of Mary Help of Christians at Brezje. **The sixth section of the route - length 1.25 km.**



The trail is marked and equipped with denoted pillars, benches, toilets and two drinking pots (drinking water). The sign-in book is located at the following address; Hudo 12 (Alenka Vidmar, tel.: 041754 166) at the chapel at Brezje in Tržič 42 (family Ovsenek, tel.: 031652557, 051652557) – Pr' Matičk, where two info spots are.

www.roznovenskapot.si





LIN 2010 - ODKRIVAIMO SKRITE KOTIČKE NAŠEGA PODEŽELIA: LAS GORENISKA KOŠARICA














Issued by the Municipality of Tržič. Text: Jana Grohar. Translation: Anna Hladnik. Designed by: Nimbus d.o.o. Photos: Jana Grohar, Romana Šlibar Pačnik, Tomaž Sedej. Print: 1000 copies. Published in 2012.





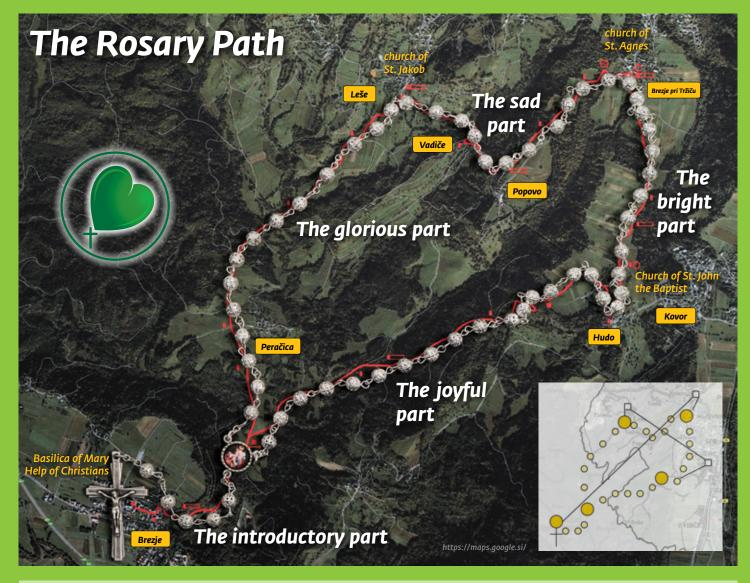
Municipality of Tržič and Municipality of Radovljica

Explore the hidden corners of our countryside



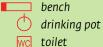
The Beloved Slovenian house is situated in the middle of quiet lawns!

Do you still respectfully keep your most precious treasure?



Legend:

- ─ Information desk of the whole route
- primary element marking the way
- secondary element marking the way



The path is in the shape of the Rosary.

The directions from the Basilica of Mary Our Help at Brezje to the church of St. Neža at Brezje pri Tržiču and from the church of St. Janez Krstnik at Kovor to the church of St. Jakob at Leše are represented by a cross. On it is a rosary and because of this the content of this route invites you to think about the Secrets of the Holy Rosary.

The content is consistent with the configuration of the terrain, the natural distribution of the areas of forests, meadows and fields, and most notably includes the content of the special natural treasure – the Peračica creek and its tributaries, which also constitutes the most beautiful natural orientation in the area.

The circular route takes us along the old pilgrim routes in the largely uninhabited territory of two municipalities (Tržič and Radovljica), three parishes (Brezje, Kovor and Leše) and at the same time also four local communities (Mošnje, Kovor, Brezje pri Tržiču and Leše). On these routes people made pilarimages to Mary Our Help at Brezje.

DESCRIPTION AND LENGTH OF THE ROSARY PATH

Path length is 12.20 km, the first section of the route (from Brezje to the turning for Peračica) is walked twice. counted twice. The trail begins in front of the basilica at Brezje and runs east through the village Brezie along the local road towards Peračica. It ends again at Brezje.

The introductory partThe path follows the local road from Basilica of Mary Help of Christians to a crossing leading to Peračica. The first section of the route - length 1.25 km.



The joyful part

It begins at the crossing leading to Peračica. It runs along the local road towards homestead "pr' Janežč" and then branches off to the right on a forest road towards the stream Strašnik and continues through the woods to The Hudo field.

The second section of the route - length 1.85 km

